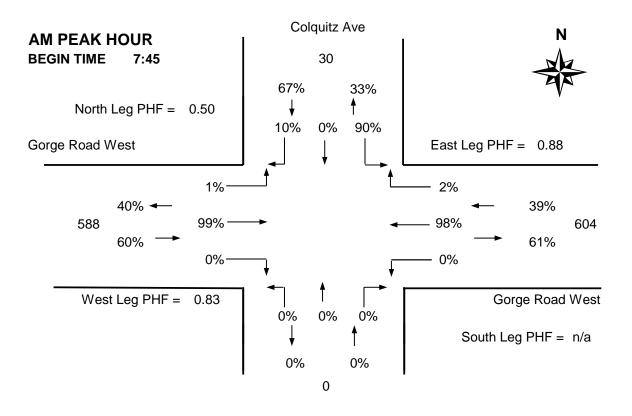
Gorge Road West @ Colquitz Avenue

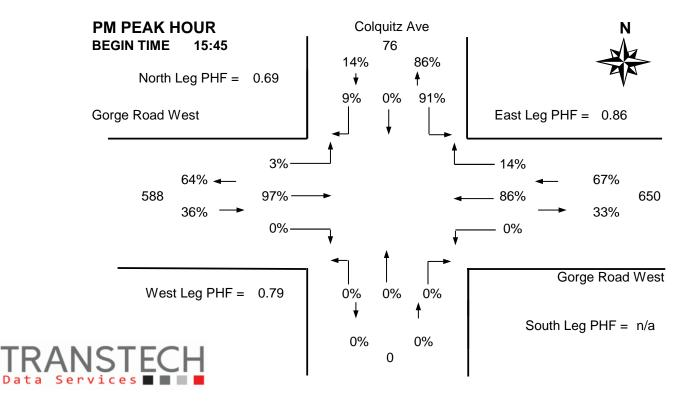
Tuesday, February 21, 2017



The data presented here is for information purposes only and should not be considered authoritative for construction, geotechnical, engineering, navigational, legal, or other site-specific uses. The information shared is owned by the Transportation Division of the Engineering Department at the District of Saanich. Accuracy is not guaranteed.

Major Route: Minor Route: Date: Filename: Gorge Road West Colquitz Avenue Tuesday, February 21, 2017 Gorge Road West@Colquitz-Feb21-2017.xls Station #: Intersection Type: East/West Route: Weather: TIN001098 3-leg north approach Gorge Road West Clear and dry





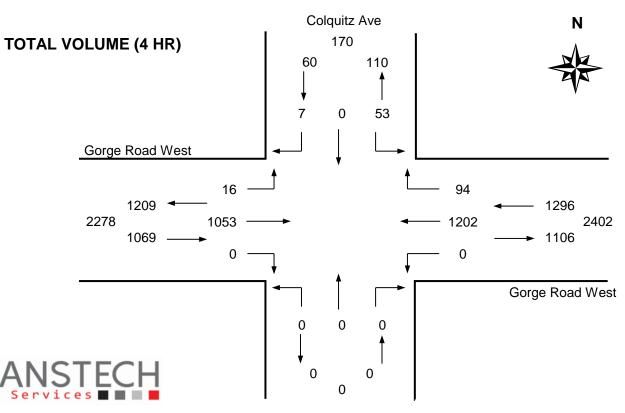
Major Route: Minor Route: Date: Filename: Gorge Road West Colquitz Avenue Tuesday, February 21, 2017 Gorge Road West@Colquitz-Feb21-2017.xls Station #: Intersection Type: East/West Route: Weather: TIN001098 3-leg north approach Gorge Road West Clear and dry

Comments:

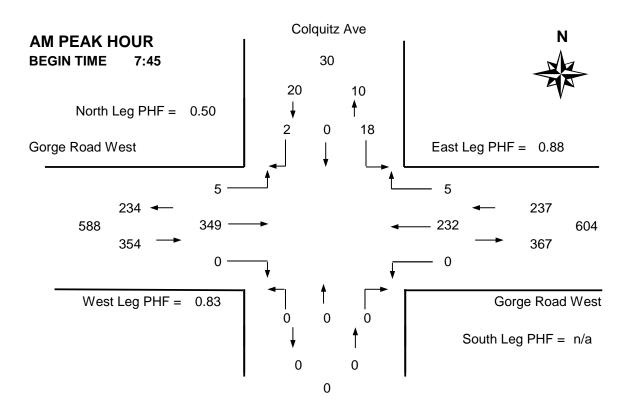
Vehicle Data

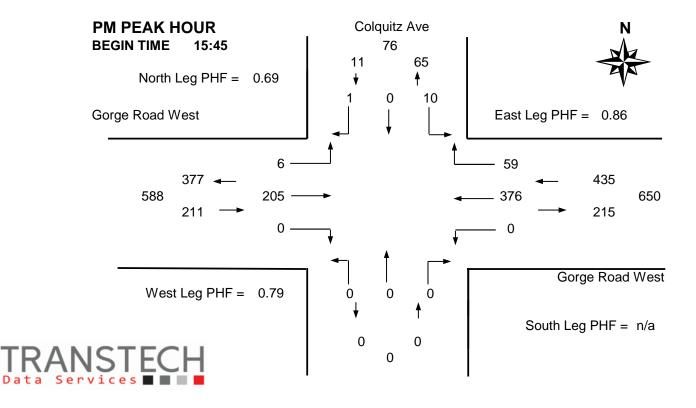
Data

-																		
Time		Iquitz A		_			Gorge Road West Gorge Road West											
Period		om Nor		Fro	om Sol	ıth	Fr	om We	est	Fr	om Ea	st	15 Min	Hourly			trians	
Starting		Thru	Right	Left	Thru	Right	Left	Thru	Right	Left	Thru	Right	Total	Total	Ν	S	W	Е
7:30	5		1				0	81			45	0	132	-	0		1	
7:45	3		1				0	88			45	2	139 *	-	0		0	
8:00	9		1				2	77			63	1	153 *	-	0		2	
8:15	3		0				1	105			59	0	168 +	592	0		0	
8:30	3		0				2	79			65	2	151 *	611	1		1	
8:45	4		0				0	76			55	0	135	607	0		3	
9:00	6		1				1	70			51	0	129	583	1		2	
9:15	3		0				0	54			57	2	116	531	0		3	
Total	36	0	4	0	0	0	6	630	0	0	440	7	1123	-	2	0	12	0
Pk Hr	18	0	2	0	0	0	5	349	0	0	232	5	611 *	-	1	0	3	0
Pk Hr	0.50	n/a	0.50	n/a	n/a	n/a	0.63	0.83	n/a	n/a	0.89	0.63	0.91	* = Pea	ak hou	ır		
Factor	ctor 0.50				n/a		0.83			0.88			+ = Peak 15 minutes					
15:30	1		0				1	54			110	4	170	-	0		2	
15:45	3		1				1	45			110	8	168 *	-	1		5	
16:00	2		0				1	60			100	27	190 +	-	0		5	
16:15	2		0				1	36			72	11	122 *	650	4		4	
16:30	3		0				3	64			94	13	177 *	657	0		5	
16:45	2		1				0	57			89	17	166	655	2		3	
17:00	1		0				1	46			89	5	142	607	0		2	
17:15	3		1				2	61			98	2	167	652	0		0	
Total	17	0	3	0	0	0	10	423	0	0	762	87	1302	-	7	0	26	0
Pk Hr	10	0	1	0	0	0	6	205	0	0	376	59	657 *	-	5	0	19	0
Pk Hr	0.83	n/a	0.25	n/a	n/a	n/a	0.50	0.80	n/a	n/a	0.85	0.55	0.86					
Factor					n/a			0.79			0.86			-				



Major Route: Minor Route: Date: Filename: Gorge Road West Colquitz Avenue Tuesday, February 21, 2017 Gorge Road West@Colquitz-Feb21-2017.xls Station #: Intersection Type: East/West Route: Weather: TIN001098 3-leg north approach Gorge Road West Clear and dry





Major Route: Minor Route: Date: Filename: Gorge Road West Colquitz Avenue Tuesday, February 21, 2017 Gorge Road West@Colquitz-Feb21-2017.xls Station #: Intersection Type: East/West Route: Weather: TIN001098 3-leg north approach Gorge Road West Clear and dry

Comments:

Bicycle Data

Time	Colquitz Ave						Gorge Road West			Gorge	e Road	West		
Period	From North		From South			From West			F	rom Ea	st	15 Min	Hourly	
Starting	Left	Thru	Right	Left	Thru	Right	Left	Thru	Right	Left	Thru	Right	Total	Total
7:30	0							2			0	0	2 +	-
7:45	0							1			0	0	1 *	-
8:00	0							0			0	0	0 *	-
8:15	0							2			0	0	2 *	5
8:30	0							2			0	0	2	5
8:45	0							1			0	0	1	5
9:00	0							0			0	0	0	5
9:15	0							0			0	0	0	3
Total	0	0	0	0	0	0	0	8	0	0	0	0	8	-
Pk Hr	0	0	0	0	0	0	0	5	0	0	0	0	5 *	-
15x4	0	0	0	0	0	0	0	8	0	0	0	0	8 +	-
15:30	0							0			3	1	4	-
15:45	0							0			0	0	0	-
16:00	0							1			2	0	3 *	-
16:15	0							1			2	1	4 *	11

16:00	0							1			2	0	3 *	-
16:15	0							1			2	1	4 *	11
16:30	0							1			1	0	2 *	9
16:45	1							2			2	2	7 +	16
17:00	0							0			0	0	0	13
17:15	0							0			3	0	3	12
Total	1	0	0	0	0	0	0	5	0	0	13	4	23	-
Pk Hr	1	0	0	0	0	0	0	5	0	0	7	3	16 *	-
15x4	4	0	0	0	0	0	0	8	0	0	8	8	28 +	-

